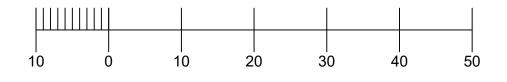
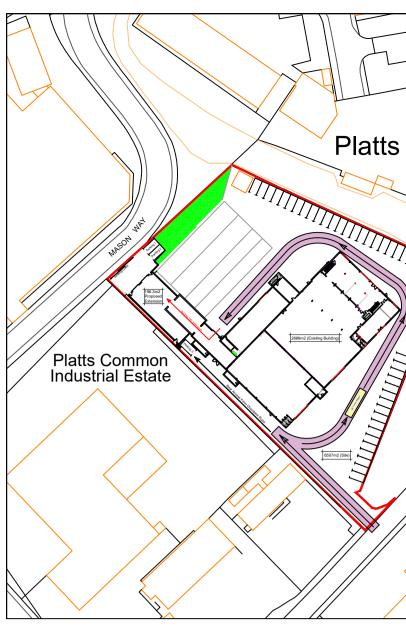


Produced on 01 June 2023 from the Ordnance Survey National Geographic Database and incorporating surveyed revision available at this date. This map shows the area bounded by 436868 401281,437068 401281,437068 401481,436868 401481,436868 401281 Crown copyright and database rights 2023 OS 100054135. Supplied by copla Itd trading as UKPlanningMaps.com a licensed Ordnance Survey partner (OS 100054135). Data licence expires 01 June 2024. Unique plan reference: v4d//957531/1291419



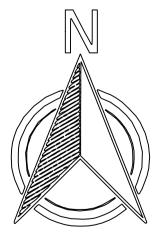


Survey partner (OS

Produced on 01 June 2023 from the Ordnance Survey National Geographic Database and incorporating surveyed revision available at this date. This map shows the area bounded by 436868 401281,437068 401281,437068 401481,436868 401481,436868 401281 Crown copyright and database rights 2023 OS 100054135. Supplied by copia ltd trading as UKPlanningMaps.com a licensed Ordnance Survey pro Data licence expires 01 June 2024. Unique plan reference: v4d/y57531/1291419

 Image: Non-state
 Image: Non-state<

01856 898 022 www.UKPlanningMaps.com



	NOTES
Common	
Three T's Business Park	
Scale at: 1:1250	
0054135).	
	N/A N/A N/A REV: DESCRIPTION: BY: DATE: STATUS:
	Inspo & Co Architectural services
	16 Brownroyd Avenue, Royston. Barnsley S71 4NU Tel: 07931299470
	CLIENT: Mr Andrew O'Callaghan
	(Symphony Services Ltd) PROJECT TITLE: PROPOSED ALTERATIONS TO Ward Shoes Building. Platts Common Ind Est, Chambers Road, Hoyland. Barnsley. S74 9SA
	DRAWING TITLE: Proposed Site Plan
	SCALE AT A1:DATE:DRAWN:CHECKED:1:52019/12/24SOCPROJECT NO:REVISION:0114AA