

## Legend

Total curtilage including adopted highway

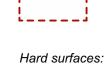


Developable area

North-Eastern Highways Area\*



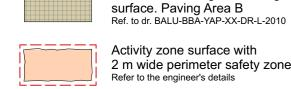
Electrical cable easement areas



Proposed hard surface. Ref. to dr. BALU-BBA-YAP-XX-DR-L-2010



Pedestrian and light vehicle graded surface. Paving Area A
Ref. to dr. BALU-BBA-YAP-XX-DR-L-2010 Pedestrian and light vehicle graded



Activity zone surface with 2 m wide perimeter safety zone. Refer to the engineer's details

Impact attenuation surface Ref. to dr. BALU-BBA-YAP-XX-DR-L-2010



Concrete surface Ref. to dr. BALU-BBA-YAP-XX-DR-L-2010 Existing deterrent pavement to be



Existing tarmac surface to be retained Hard surface (outside application boundary)

retained



Delineated (pedestrian/ cyclists) shared surface of variable width (min 3.5 m)

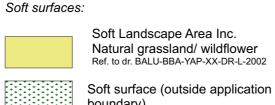


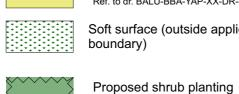
Proposed steps with tactile pavement (TP) Ref. to dr. BALU-BBA-YAP-XX-DR-L-2010



Proposed slab-on-edge wall Ref. to dr. BALU-BBA-YAP-XX-DR-L-2010

Existing brick retaining wall. To be retained Ref. to dr. BALU-BBA-YAP-XX-DR-L-2010





boundary)



Ref. to dr. BALU-BBA-YAP-XX-DR-L-2002 Proposed trees. Indicative location and size. Native and introduced.

Ref. to dr. BALU-BBA-YAP-XX-DR-L-2001



Existing vegetation to remain. Ref. to Arboricultural Impact Assessment & Preliminary Arboricultural Method Statement by Thompsons Consultancy

Existing vegetation. Root Protection Area

Ref. to Arboricultural Impact Assessment & Preliminary



Arboricultural Method Statement by Thompsons Consultancy

Existing vegetation to be removed

Fencing and barriers: Proposed railings. Ref. to dr. BALU-BBA-YAP-XX-DR-L-2201

Proposed knee-high barrier Ref. to dr. BALU-BBA-YAP-XX-DR-L-2201

Proposed kissing gate Ref. to dr. BALU-BBA-YAP-XX-DR-L-2201 Weldmesh fencing. Part of the Youth



Zone proposal Existing palisade fencing. Part of Substation fencing



Proposed steel handrails Ref. to dr. BALU-BBA-YAP-XX-DR-L-2201 Proposed steel K-barriers.

The adjustable width of the opening varies from 370 to 750 mm. To be discussed with BMBC before Ref. to dr. BALU-BBA-YAP-XX-DR-L-2201 Proposed removable hand-operated bollards with BMBC district padlocks Ref. to dr. BALU-BBA-YAP-XX-DR-L-2201

Seat Type 1 Ref. to dr. BALU-BBA-YAP-XX-DR-L-2010

Seat Type 2 Ref. to dr. BALU-BBA-YAP-XX-DR-L-2010 Picnic set Type 1 Ref. to dr. BALU-BBA-YAP-XX-DR-L-2010

Canopy Type 1 Ref. to dr. BALU-BBA-YAP-XX-DR-L-2010

Proposed interpretation boards Ref. to dr. BALU-BBA-YAP-XX-DR-L-2010 Proposed signage, including road signs Ref. to dr. BALU-BBA-YAP-XX-DR-L-2010

Proposed litter bin Ref. to dr. BALU-BBA-YAP-XX-DR-L-2010 Proposed external lighting element. Refer to engineer's drawings for details. Location to

Proposed cycle stands 11111 Ref. to dr. BALU-BBA-YAP-XX-DR-L-2010

# Access points:

Main access point. Public access

Secondary access point. (Service route).

Access point. (Service route). No public access

Proposed levels (outline). Ref to civil engineer drawing for details Embankments of various steepness 1:2.5 -1:4. Ref. to the civil engineer's drawings

Swale indicative. Ref. to the civil engineer's drawings imaginative road layout to allow future provision for service vehicle movement.

Youth Social Space and Canopy/ Shelter. Ref to drawing BALU-BBA-YAP-XX-DR-L-2003

Parkour area. Not included in the contract works. Subject to Sports England funding

\* - North-Eastern Highways Area outside extent of current proposals, this is therefore indicative only and to be further developed latterly in collaboration with Highways Authority under S278 works

P13	Stage 4 issue	AF	SR	10/02/2025
P12	Tree survey updated	AF	SR	27/01/2025
P11	An additional access point to the activity area has been added, and a group of trees has been relocated.	AF	SR	10/01/2025
P10	2.0 m safety zone adjusted. Litter bins repositioned	AF	SR	06/01/2025
P09	Activity area shifted by 2.0 m. 2.0 m safety zone added	AF	SR	20/12/2024
P08	Additional clarification provided for the Parkour area	AF	SR	09/12/2024
P07	New activity area design	AF	SR	06/12/2024
P06	Cycle stands and bollards added, additional U-cat trees designated for removal, Active travel route width clarified	AF	SR	14/10/2024
P05	Additional notes have been included for the northern boundary treatment and	AF	SR	25/09/2024

This document is © Bond Bryan Architects Ltd.

If in doubt ASK. Drawing measurements shall not be obtained by scaling. Verify all dimensions prior to construction.

Immediately report any discrepancies on this document to the Originator. This document shall be read in conjunction with associated models, specifications and related consultants' documents.

Ν

P03 Clarification for the North-Eastern Area added SR SR 16/07/2024 P02 Issued for Planning- Stage 3 AF SR 03/05/2024 AF Drawn Checked Date

Retractabel bollards at the NE entrance AF SR 09/08/2024



BOND BRYAN

e info@bondbryan.co.uk

w www.bondbryan.co.uk

**Barnsley Metropolitan Borough Council** 



the substation

P01 First issue

Rev Description

**Barnsley Levelling Up Fund** 

### Landscape Masterplan

Revision description

Preliminary

Youth Zone Activity Park

Originator project ref Purpose of Issue For information 23048 Scale(s) 1:500

Paper size

**A1** 

project originator volume level type role number

BALU-BBA-YAP-XX-DR-L-1012

revision P13